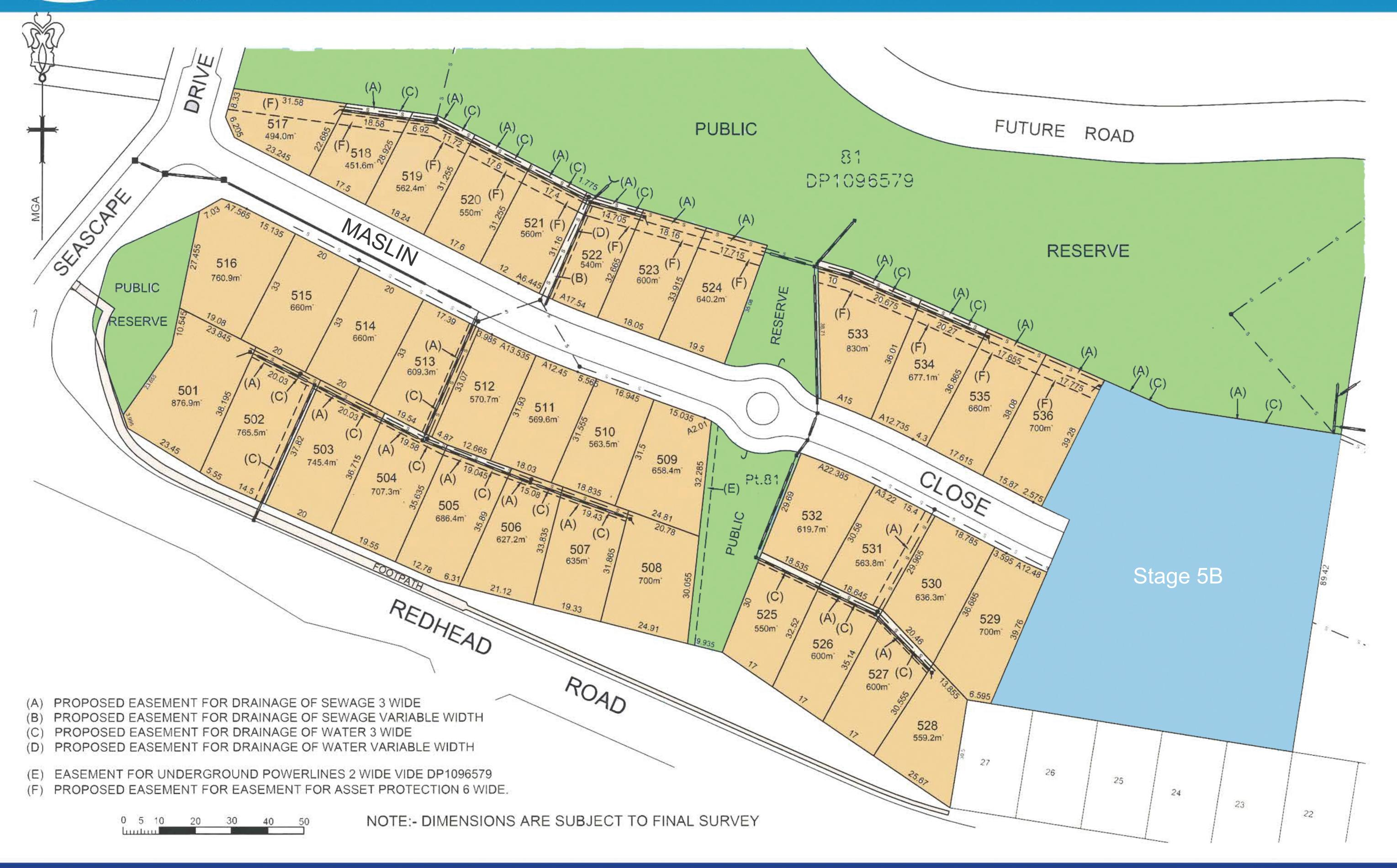
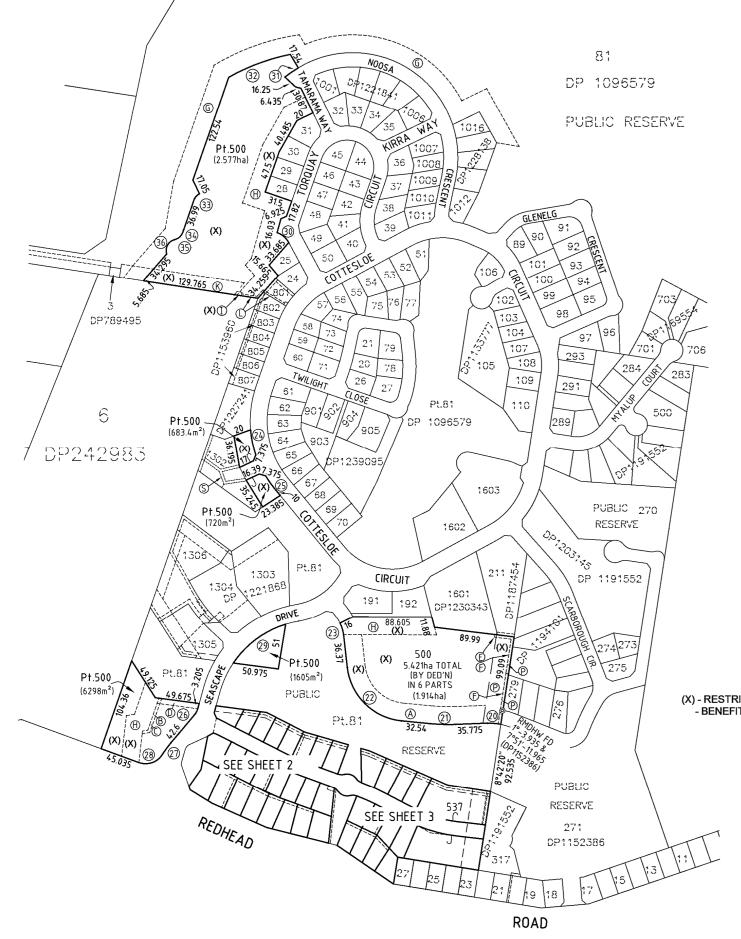


SEAS(APE Stage 5A





Line	Arc	Radius
20	15.065	62
21	28.05	208
22	92.575	68
23	14.32	42
24	29.275	119.5
25	17.28	119.5
26	9.09	21.5
27	16.285	118.5
28	30.16	22.2
29	74.575	110.5
30	17.655	23.8
31	18.34	159.28
32	73.765	234
33	8.185	12.5
34	3.285	107
35	12.175	12.5
36	20.71	12.5

- A EASEMENT FOR ASSET PROTECTION ZONE 20 WIDE VIDE DP1187454
- B EASEMENT FOR DRAINAGE OF SEWAGE 3 WIDE VIDE DP1096579
- © EASEMENT FOR DRAINAGE OF WATER 3 WIDE VIDE DP1096579
- (D) EASEMENT FOR ASSET PROTECTION ZONE 6 WIDE VIDE DP1096579
- (E) EASEMENT FOR DRAINAGE OF SEWAGE 3 WIDE VIDE DP1230343
- (F) EASEMENT FOR DRAINAGE OF WATER 3 WIDE VIDE DP1230343
- (G) EASEMENT FOR ASSET PROTECTION ZONE 20 WIDE & VARIABLE WIDTH VIDE DP1096579
- EASEMENT FOR ASSET PROTECTION ZONE 20 WIDE & VARIABLE WIDTH VIDE DP1096579
- (Î) EASEMENT FOR MULTI-PURPOSE ELECTRICAL INSTALLATION 3.8 WIDE VIDE DP1096579
- (R) EASEMENT FOR MULTI-PURPOSE ELECTRICAL WORKS 15 WIDE VIDE DP1096579
- EASEMENT FOR UNDERGROUND POWERLINES 2 WIDE VIDE DP1096579
- P EASEMENT FOR ASSET PROTECTION ZONE 20 WIDE VIDE DP1149961
- S EASEMENT FOR DRAINAGE OF SEWAGE 3 WIDE VIDE DP1203629

(X) - RESTRICTION ON THE USE OF LAND (NO.3 ,4 & 5) - DP1169554

- BENEFITED BY: EASEMENT FOR DRAINAGE OF WATER 3 WIDE DP1096579
 - EASEMENT FOR ASSET PROTECTION 20 WIDE & VARIABLE DP1096579
 - RIGHT OF ACCESS VARIABLE WIDTH DP1096579
 - EASEMENT FOR DRAINAGE OF WATER 3 WIDE DP1104971
 - EASEMENT FOR DRAINAGE OF WATER VARIABLE WIDTH DP1133777

SURVEYOR

Name: Steven Peter Whiteman Date: 27th September 2018

Reference: 1908S5A

PLAN OF SUBDIVISION OF LOT 1604 DP1233371

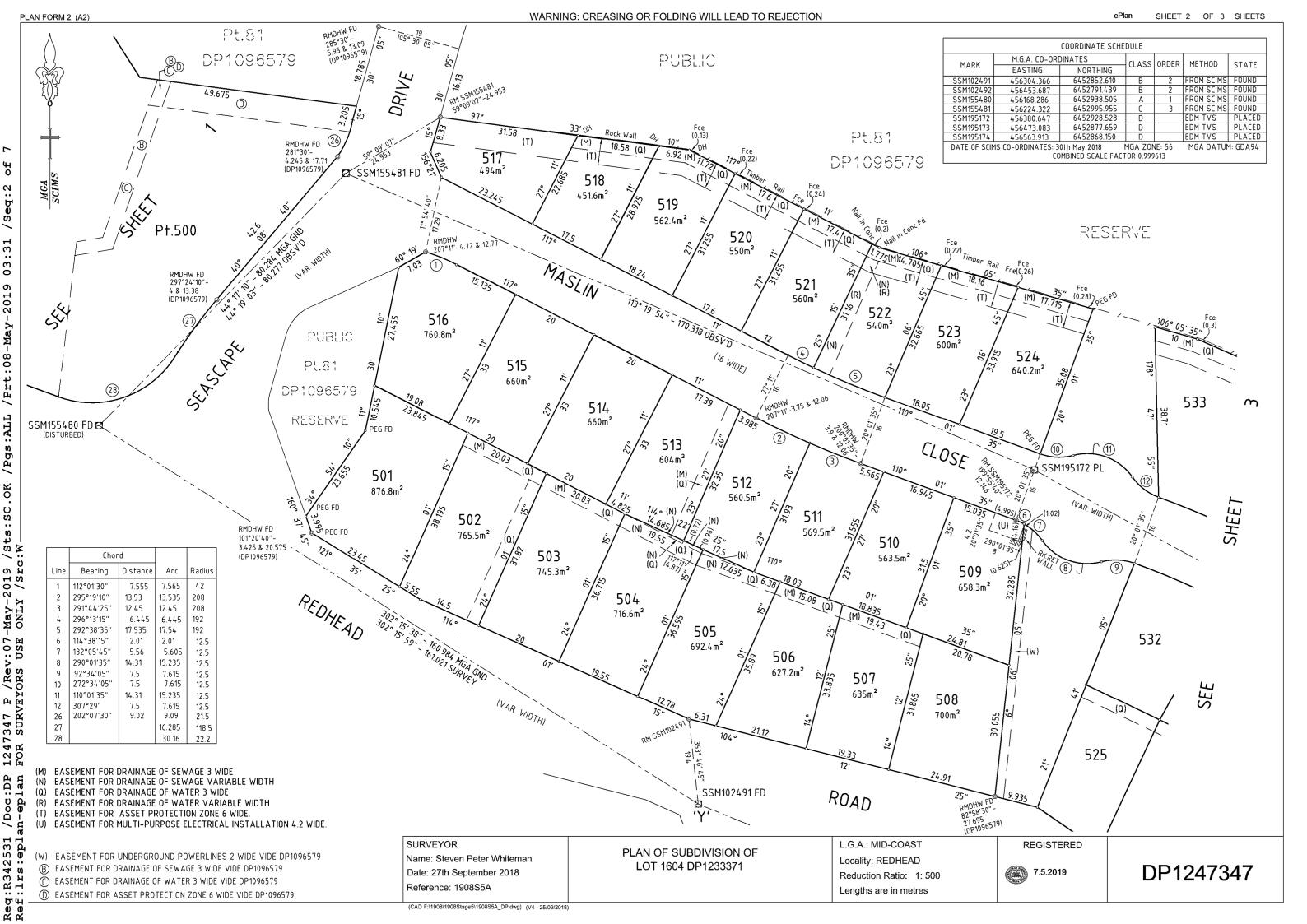
L.G.A.: MID-COAST Locality: REDHEAD Reduction Ratio: 1: 3000

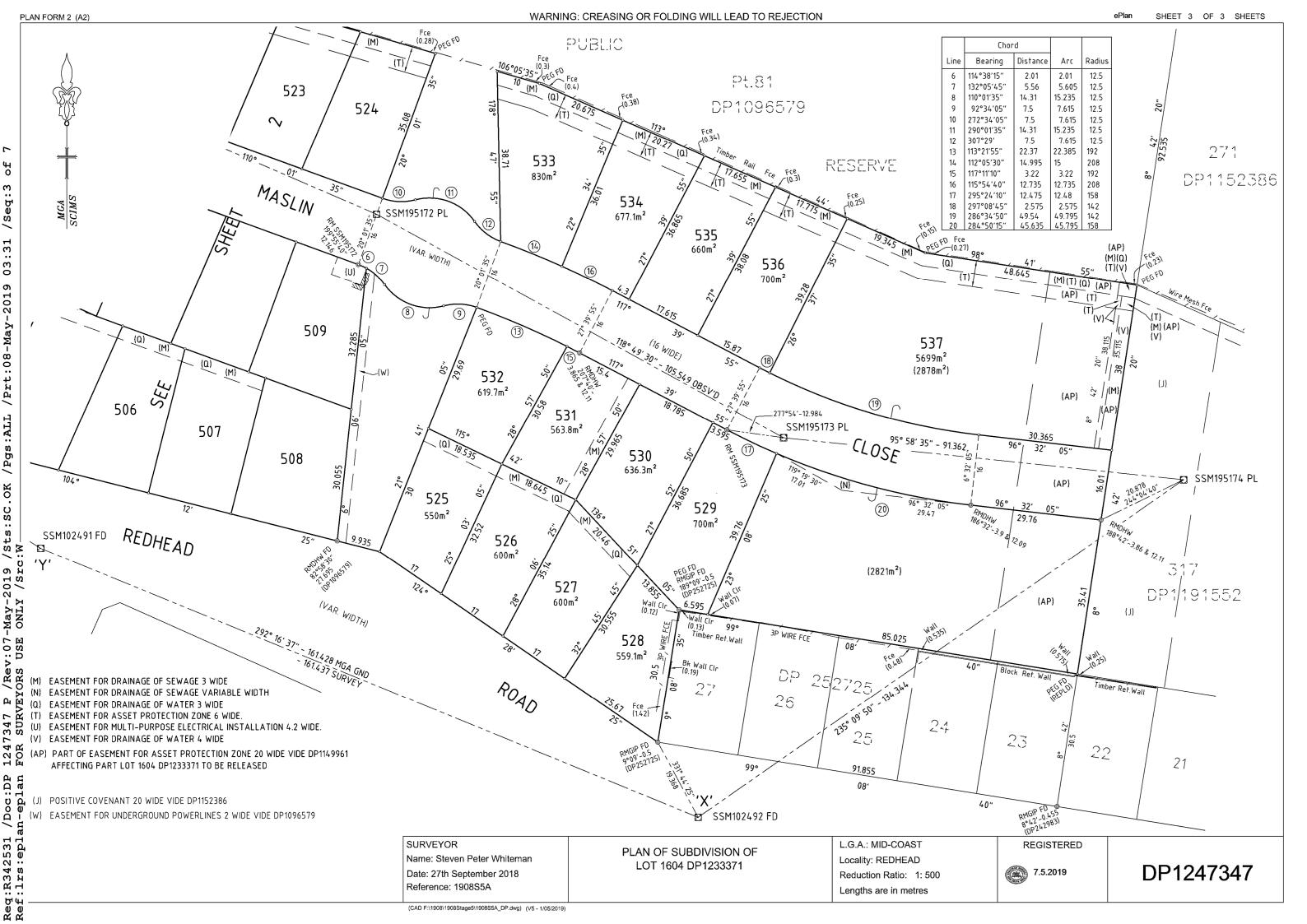
Lengths are in metres

REGISTERED



DP1247347





SEAS(APE Stage 5B

